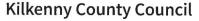


## Comhairle Chontae Chill Chainnigh

Halla an Chontae Sraid Eoin Cill Chainnigh R95 A39T

Pobail agus Áiteanna Inbhuanaithe a Chruthú



County Hall John Street Kilkenny R95 A39T



Creating Sustainable Communities and Places

Date: 5th September, 2024

Our ref: D28/698/E

TO: THE CATHAOIRLEACH AND EACH MEMBER OF KILKENNY

**COUNTY COUNCIL** 

RE: DISPOSAL OF INTEREST IN LAND AT KNOCKMOYLAN, MULLINAVAT, CO.

**KILKENNY** 

A Chara,

Notice is hereby given, that at a meeting of the Council to be held after the expiration of 10 days from the date of this notice, it is the intention of Kilkenny County Council, in accordance with Section 183 of the Local Government Act, 2001, to dispose of its interest in land at Knockmoylan, Mullinavat – as identified on the attached map - to Liam Grant and Elaine Wall, Knockmoylan, Mullinavat, Co. Kilkenny.

Area measures 426m² (0.0426 ha). The Consent of the Minister for Housing, Local Government and Heritage is not required.

## **BACKGROUND**

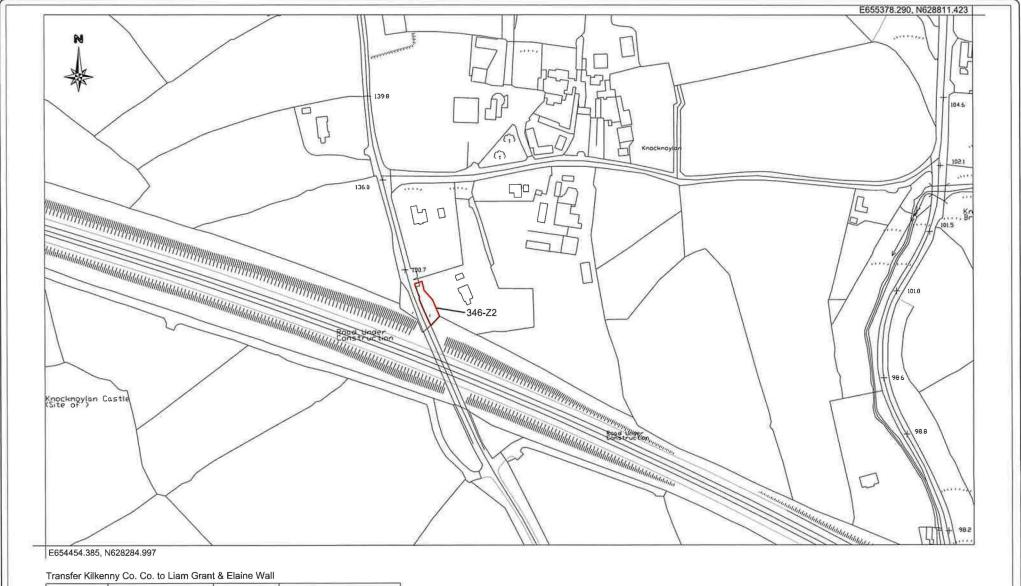
This land was acquired by CPO as part of the M9 Motorway. Plot 346-Z2 is surplus land and is within the garden of Mr Grant and Ms Wall's property.

Transport Infrastructure Ireland have approved this transaction. Liam Grant and Elaine Wall will be responsible for Kilkenny County Council's legal fees associated with the transaction.

Mise, le meas,

Martin Prendiville

Martin Prendiville Head of Finance



 Plot
 Area
 Folio
 Owner

 346-Z2
 0.0426 ha (0.1 acres)
 KK31201F
 Kilkenny County Council





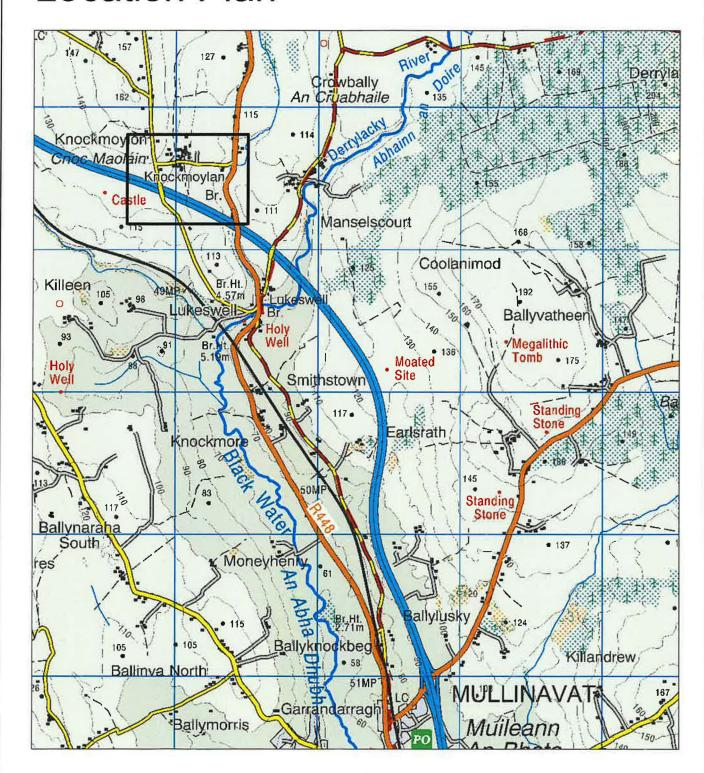
KILKENNY COUNTY COUNCIL Comhairle Chontae Chill Chainnigh

HOAD OCSION SECTION, I DEAN STREET. KILKENNY.

Res	Ву	Date	Онинали

Project. M9 Mato	M9 Motorway			
Campo				
Tale Land at Knockmoylan				
Designed By	Fire Name.	Drawing No M9-CPO/346-2A		
Drosen By ABM:	Scale 1 2500 (# A))			
Checked By	Date B March 24			

## **Location Plan**



Land at Knockmoylan, Mullinavat, Co Kilkenny